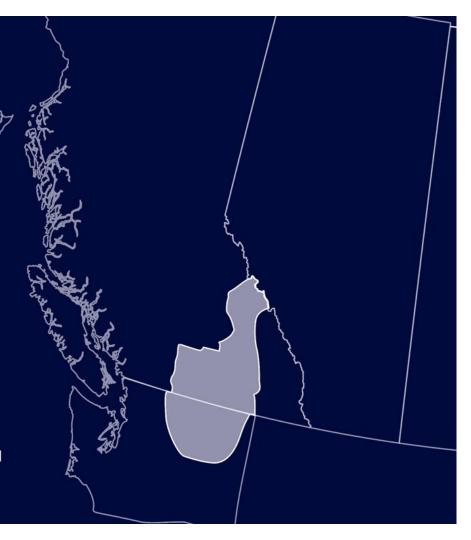

Oyama Isthmus and



We respectfully acknowledge that the land on which we gather is the unceded territory of the Syilx (Okanagan) Peoples kwu 4ə c'uləl'u?s i? l təmxwula?xws i? syilx tali əc ha? stim a4i? əc mistim axa? i? təmxwula?xwselx lut pənkin kl swit t'ə xwic'xmselx Nous tenons à souligner que les terres sur lesquelles nous sommes rassemblés font partie du territoire non cédé des Syilx (Okanagan)





INTERLAKEN, showing Woodland Park on left.


Send for List of Lakeside Properties.



H. P. LEE, VERNON, B.C.





Oyama Isthmus



Oyama Isthmus

If you were in this situation, what do you think is the best way to transport your boat and goods across the land to the other lake?







Kalamalka and Woods Lake 1900-1910 1999.000.025

Oyama Isthmus



After the Canal was built, the lake levels dropped by about 4 feet exposing a natural shelf along the lake.



Oyama, bridge built over the canal



Oyama, bridge built over the canal, as it is today



Oyama, bridge built over the canal, as it is today




Oyama, bridge built over the canal, as it is today



Oyama, bridge built over the canal, as it is today

- How does development affect the environment for the Isthmus?
- What do you think were some of the benefits of making the canal between the two lakes? What were some of the consequences?
- Should there be a concept of "acceptable consequences" when it comes to land development? If so, what is acceptable? If not, how do we balance needs of a community with respect to the environment?





Copyright © 2021 Lake Country Heritage and Cultural Society 11255 Okanagan Center Road West Lake Country, BC V4V 2J7

All rights reserved. No part of this publication may be produced, stored in a retrieval system, or transmitted, in any form or by any means, electronic, mechanical, photocopying, recording, or otherwise, without prior written permission of the publisher.